

Infrastructure and Planning Bulletin March 2023

Alcohol licensing

The following alcohol applications were received:

2021/22	Jul	Aug	Sep	Oct	Nov	Dec	Jan	Feb	Mar	Apr	May	Jun
Special licences	4	4	7	7	3	4	5	6	9			
Managers	6	4	6	5	2	2	5	5	6			
certificates												
Licence renewals	1	4	0	0	0	0	0	0	0			
2021/22	Jul	Aug	Sep	Oct	Nov	Dec	Jan	Feb	Mar	Apr	May	Jun
Special licences	8	3	3	4	2	2	1	4	2	2	4	1
Managers	5	3	6	1	7	5	1	5	3	1	5	1
certificates												
Licence renewals	15	3	0	2	0	1	0	0	1	1	3	3
2020/21	Jul	Aug	Sep	Oct	Nov	Dec	Jan	Feb	Mar	Apr	May	Jun
Special licences	6	3	3	4	7	4	4	5	10	8	3	5
Managers	5	5	5	4	5	1	5	3	2	1	1	5
certificates												
Licence renewals	0	0	0	0	0	2	0	0	1	0	0	1
New Licence	1	0	0	0	0	0	0	0	0	0	0	0
Licence variation	0	0	1	0	0	0	0	0	0	0	0	0
2019/20	Jul	Aug	Sep	Oct	Nov	Dec	Jan	Feb	Mar	Apr	May	Jun
Special licences	9	3	6	2	13	3	5	2	3	1	0	1
Managers	3	1	5	5	8	3	3	6	5	3	1	1
certificates												
Licence renewals	2	0	3	0	0	1	0	0	0	0	0	2

*as at 31 March 2023

Abandoned vehicles

The following customer service requests regarding abandoned vehicles were received:

	Jul	Aug	Sep	Oct	Nov	Dec	Jan	Feb	Mar	Apr	May	Jun
2019/20	5	6	5	4	2	2	3	4	6	3	2	1
2020/21	1	1	5	3	2	2	1	1	4	3	3	0
2021/22	2	4	1	0	1	1	3	2	3	4	0	2
2022/23	3	1	0	1	2	0	0	0	3			

*as at 31 March 2023

Noise control

The following customer service requests for noise complaints were received:

2022/23	Jul	Aug	Sep	Oct	Nov	Dec	Jan	Feb	Mar	Apr	May	Jun
Complaints	6	8	12	14	8	18	13	12	12			
Seizures	0	1	0	0	0	0	0	0	0			
2021/22	Jul	Aug	Sep	Oct	Nov	Dec	Jan	Feb	Mar	Apr	May	Jun
Complaints	18	20	10	20	28	28	23	16	22	20	8	8
Seizures	0	0	2	0	3	4	0	0	1	0	0	0
2020/21	Jul	Aug	Sep	Oct	Nov	Dec	Jan	Feb	Mar	Apr	May	Jun
Complaints	10	24	26	25	20	32	31	21	20	17	14	19
Seizures	0	0	0	0	2	2	3	0	0	0	0	1
2019/20	Jul	A.u.a.	Sep	Oct	Nov	Dec	Jan	Feb	Mar	Apr	Mav	Jun
2013/20	Jui	Aug	Sep		NOV	Dee	Jan	100	ITTU	ЧЧ	itiay	
Complaints	21	18	22	20	27	30	29	17	19	19	21	14
					-							

*as at 31 March 2023

Litter

The following customer service requests regarding dumped rubbish were received:

	Jul	Aug	Sep	Oct	Nov	Dec	Jan	Feb	Mar	Apr	May	Jun
2019/20	4	2	4	1	0	2	4	2	3	1	3	3
2020/21	4	0	3	3	6	2	3	4	6	3	3	5
2021/22	1	1	1	4	5	4	4	1	1	1	3	1
2022/23	1	3	3	5	7	1	3	4	4			

* as at 31 March 2023

Animal Control

The following customer service requests regarding animal control were received:

Customer Service Requests 2022/23	ylut	August	September	October	November	December	January	February	March	April	May	June	Total
Dog attack	2	5	3	0	2	1	1	0	1				15
Enquiries	4	2	2	1	4	1	3	4	6				27
Barking	8	7	13	8	8	2	7	16	15				84
Lost/found	16	11	5	6	6	7	10	13	10				84
Rushing	1	0	5	0	0	5	0	3	2				16
Wandering	25	29	24	23	16	28	23	8	8				184
Stock/Poultry	3	8	11	13	8	7	10	9	7				76
Dogs impounded	6	5	4	3	6	5	2	6	5				42
Stock impounded	1	0	0	0	0	0	0	0	0				1
Infringement notices	1	5	3	37	3	2	1	1	1				54
Dogs rehomed	0	0	1	2	1	3	1	0	1				9
Abatement notices	0	0	0	2	0	0	0	0	0				2
Menacing classification	0	0	0	0	0	0	0	0	0				1
Dangerous classification	0	0	0	0	0	0	0	0	0				0
Prosecution	0	0	0	0	0	0	0	0	0				0

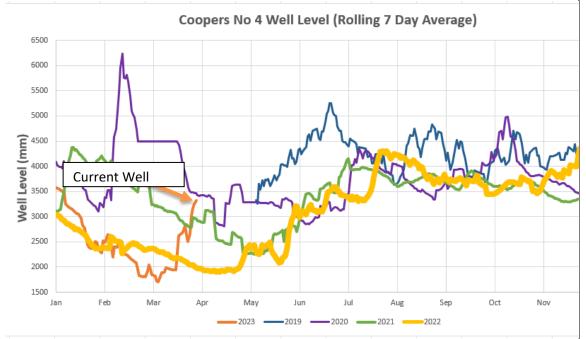
* as at 31 March 2023

Customer Service Requests 2021/22	ylul	August	September	October	November	December	January	February	March	April	May	June	Total
Dog attack	3	2	0	2	0	4	2	0	0	0	4	0	17
Enquiries	3	2	5	2	З	З	0	З	6	1	2	4	34
Barking	9	8	10	7	13	2	2	6	8	4	6	5	80
Lost/found	9	3	9	14	10	13	15	14	12	12	8	14	133
Rushing	0	0	3	0	0	4	0	0	1	0	2	1	11
Wandering	11	13	12	13	14	19	11	24	20	16	26	15	194
Stock/Poultry	13	13	5	9	12	5	13	11	6	5	10	5	107
Dogs impounded	3	2	4	6	3	7	10	5	5	4	7	8	65
Stock impounded	3	0	0	0	0	0	0	0	0	0	1	0	4
Infringement notices	1	0	0	0	19	0	10	17	8	2	5	0	62
Dogs rehomed	0	2	0	1	0	1	1	0	0	1	1	0	7
Abatement notices	1	0	0	0	0	0	0	0	0	0	0	0	2
Menacing classification	0	0	0	0	0	1	0	2	0	0	0	0	3
Dangerous classification	0	0	0	0	0	0	0	0	0	0	0	0	0
Prosecution	0	0	0	0	0	0	0	0	0	0	0	0	0

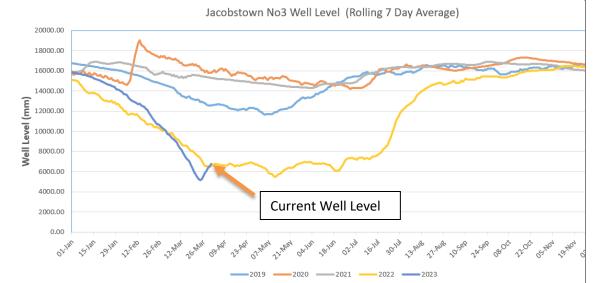
Drinking water

Gore drinking water

The level in the main bore at Cooper's well field has been dropping all year and is well below its
usual level this time last year. We have had an extended dry period and had been considering
using our emergency supply to refill the well if we didn't get the rain in the last week of March.



 As can be seen below, the Jacobstown Well got to its lowest point and we were ready to start pumping from the Mataura river to recharge the well.



- Water consumption in Gore since the start of the year averaged 4463.57 m³/day. This is a 6.5% increase for the same period last year. On 17 February, the Council imposed level 3 water restrictions in Gore. These were removed on 27 March 2023.
- Water consumption in Mataura since the start of the year averaged 1222.9 m³/day. This is a 15.5% increase from the same time last year. Mataura has been on level 3 water restrictions since 10 January.
- Leak Detection Services will be undertaking a survey of the Mataura township. This is planned for early April.
- The Council was pumping from the Mataura river from 5 February until 27 March when there had been enough rain to remain on the dam supply.

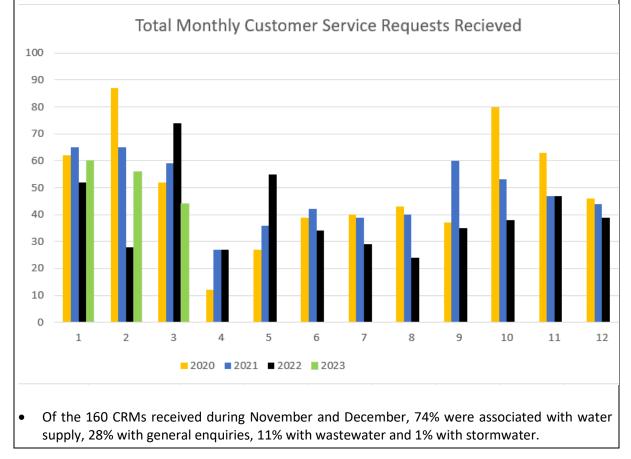
- The Mataura water treatment upgrade has started with the contractor now onsite.
- The 3 Waters team have replaced three fire hydrants which had been found to be faulty during inspections.

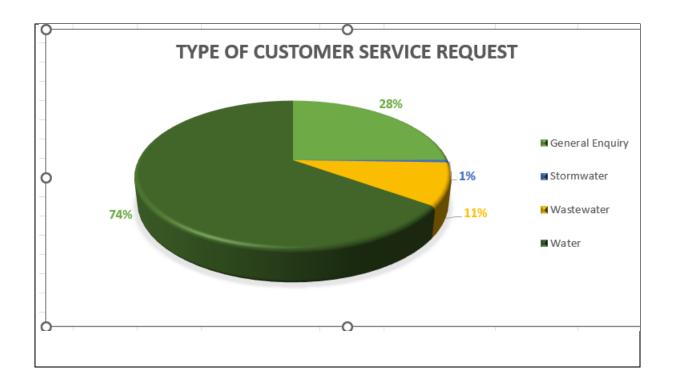
Wastewater and stormwater

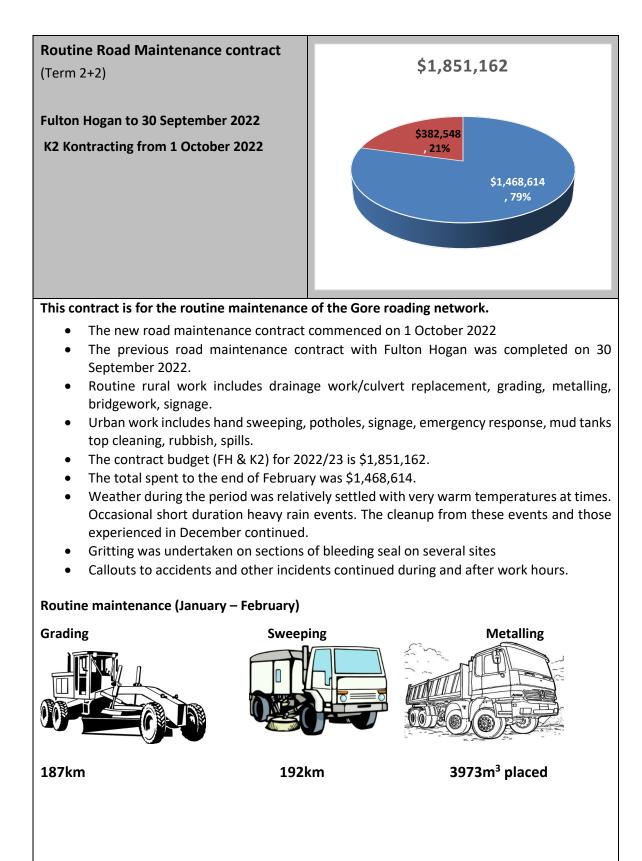
- Since the start of the year the team have replaced three wastewater laterals that have caused problems for the property owners.
- We have also replaced two stormwater sumps.
- The Gore, Mataura and Waikaka wastewater treatment plants are continuing to perform well with no discharge consent exceedances being recorded during the current reporting period.
- We have completed our annual stormwater sampling and are compiling our annual report for Environment Southland.

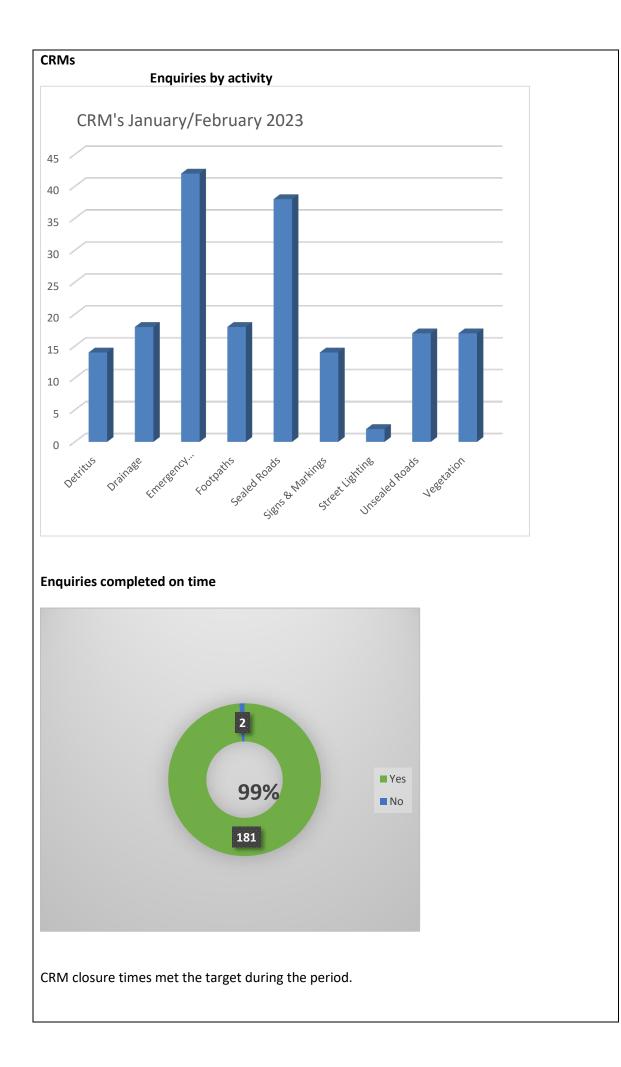
Customer service requests (CRM)

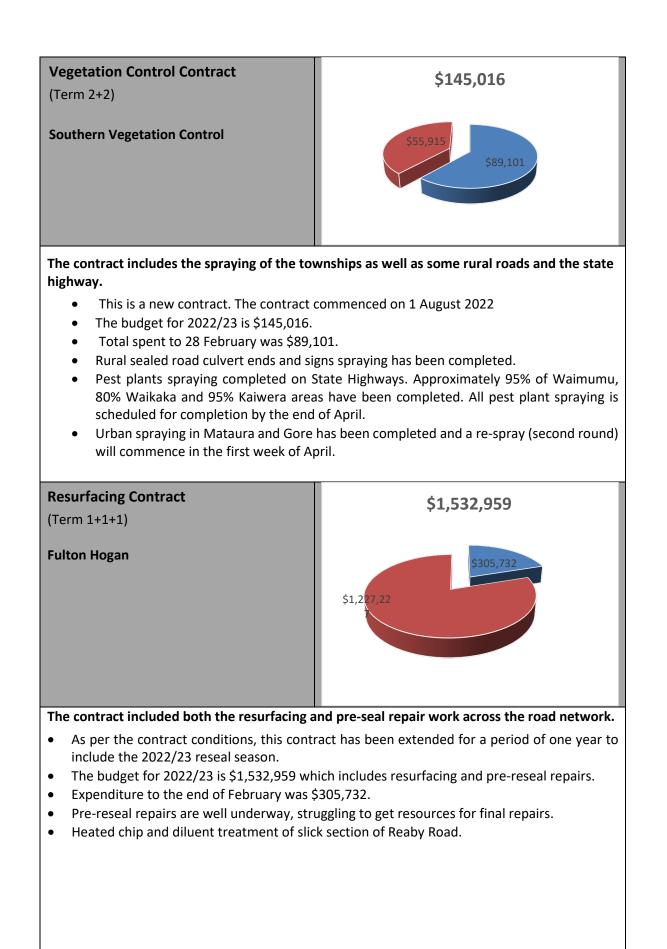
• A total of 160 CRMs were received for the first three months of the year. This is approximately in line with what is expected for this time of year.

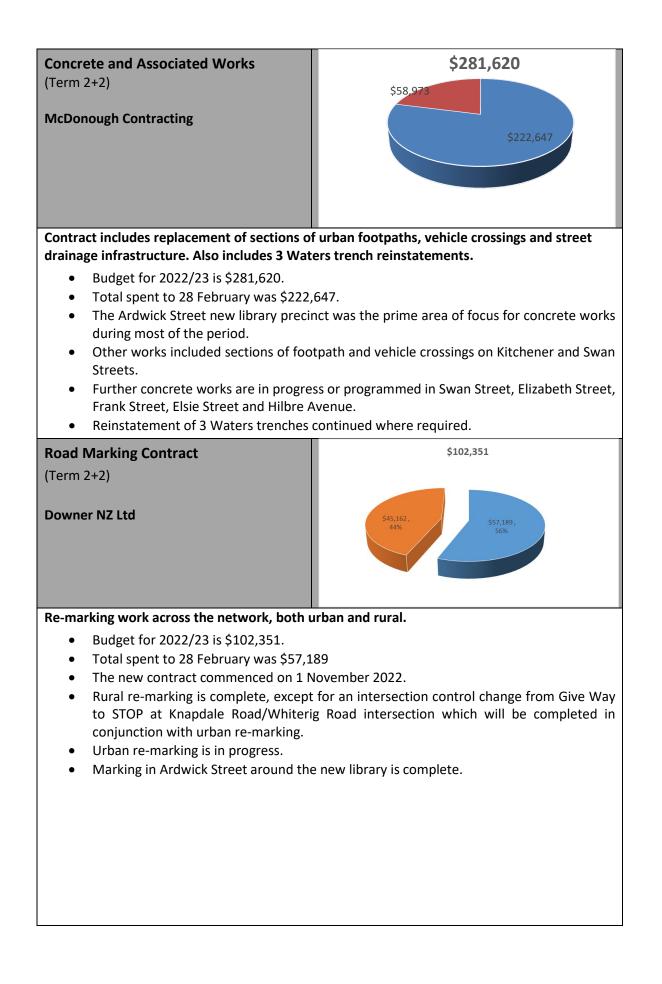


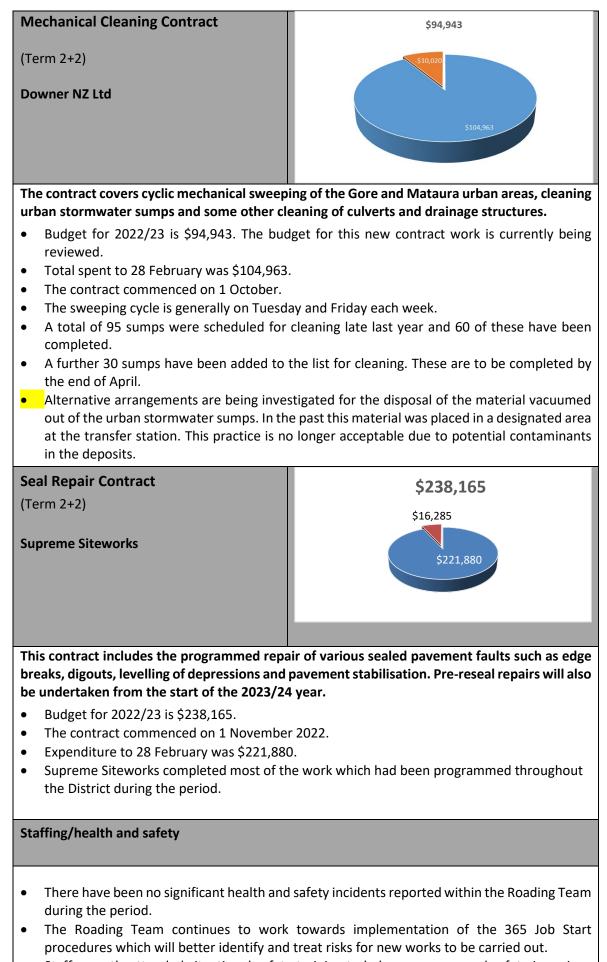












- Staff recently attended situational safety training to help assess personal safety in various work situations when dealing with the public.
- External support will continue to be used, where appropriate and available, to undertake roading tasks requiring specialised skills not available internally.

Road Safety Southland

- We continue to work with and provide a small funding contribution to the southern region road safety team (Road Safety Southland) a collaboration between ICC, SDC, and GDC.
- We continue to work with NZTA safety team with its national initiative, Road to Zero (develop a safe system free of death and serious injury).
- A recently developed nation wide speed platform will enable future regional speed reviews. Legislation to enable this has been finalised.
- Work has begun on creating a Speed Management Plan (SMP) for the District.
- Recent discussions have taken place with NZTA regarding implementation of speed management in the vicinity of schools within the district.

Asset Management

- K2 continues to carry out traffic counting on roads around the network.
- The updated draft Transportation Procurement Strategy for the Council's roading activities has been submitted to NZTA for its endorsement.
- Roading staff are currently working with a consultant to review the Transport Activity Management Plan which will inform the next Long Term Plan.

Other Network updates.

Mataura Welcome Signs

These are progressing with steel and concrete fabrication of the signs underway at Balcrom in Balclutha.

Library Precinct

Construction of kerbing and footpaths associated with the new library in Ardwick Street is complete, including road markings.

Kaiwera Downs wind farm



Waikana Road Armco culvert bridging

Preparation works are progressing prior to the arrival of major turbine components. The photo shows the protective bridge the contractor has constructed over an existing Armco (corrugated steel) culvert on Waikana Road. Bridging of the culvert is required to ensure the heavy loads do not damage or collapse the culvert.

4. REPORT FROM THE BUILDING CONTROL (Russell Paterson)

Processing timeframes

Building consent applications received in February showed a decrease however applications received in March have increased again. The pre winter influx of solid fuel heater applications seems to have started as several are being lodged every week.

- February 27 consents granted, average of 15.2 days (81% under 20 days)
- March 27 consents granted, average of 17.7 days (74% under 20 days)

Whilst the under 20 days percentage has been fluctuating for several months, it is aligned with the staff resource shortage we have been faced with for the same period. We are still utilising our processing contractor to take the overflow of applications until our in-house resources can cope with demand.

CCCs issued over the last three months are as follows,

- February 16 issued, average of 9.7 days
- March 29 issued, average of 4.0 days

Projects on the go

Following the public opening of the James Cumming Community Centre and Library recently, the Maruawai centre in the heritage precinct is now the focus project for Council initiated building works. In the private sector, jobs like the Advance Quip office/workshop, MGM office/workshop, Gorton Street gym and various other smaller commercial works are in progress, plus the usual array of residential work. The Matai Ridge infrastructure development is almost at completion however, there have not been any building consent enquiries or applications lodged yet.

Staff resourcing and welfare

The new deputy BC Manager (Tony Osborne) commenced employment at the beginning of April so the extra experienced resource within the team is greatly welcomed. Our Compliance Officer has returned to the Philippines on family leave at the moment and will be back in the office after the Easter break, his role is being monitored by others in his absence.

The team is generally in good health except for one person now working from home due to testing positive for Covid 19.

Staff training progress

Gillian Bedwell attended her graduation ceremony in Auckland recently to complete the Building Control Surveying Diploma, which was a two year course completed in late 2022. All BCA staff have been advised to be mindful of the training spend but also to continue with arranging suitable training courses as recommended in their 2022-23 training plans.

Building consent statistics for February and March 2023 are attached.

Consent numbers from 1 January 2023 – 31 March 2023						
Land use consents received	8					
Subdivision consents received	11					
Outline plan approval	1					
Total received	20					
Land use consents issued	8					
Notice of Requirement (designation)	1					
Subdivision consents issued	9					
Total issued	18					

Resource consent update

A summary of the land use and subdivision consents issued is:

- Consent for Environment Southland to understand flood protection works (stopbank upgrades);
- A designation of a power sub-station next to Mataura Valley Milk;
- A quarry on River Road, which initially will provide material to Environment Southland for stopbank upgrades;
- One setback breach, one density breach and one site coverage breach;
- An application from the Gore District Council to install a community playground next to the Mandeville aviation museum;
- An application for a residential activity in the industrial zone;
- Eight rural subdivisions which resulted in a total of 19 lots, the majority of which are rural lifestyle in nature;
- One of the rural subdivision consents included a HAIL (hazardous activities and industries list) site; and
- One variation to the McQueen Avenue Alliance Group subdivision of to amend boundary and allow for staging.

Detail of the consents issued are outlined in the following table:

Consent #	Address	Description
LU2022/207	Various	Flood Protection Works - Environment
		Southland
LU2022/231	3-5 Beustone Lane Gore	Two residential units breaching density
LU2022/233 &	212 Pioneer Highway	3 Lot rural subdivision which included HAIL
SUB2022/228		land
LU2022/234	2 Oreti Street, Gore	Residential activity in the industrial zone
LU2022/240	87 River Road	Operate a quarry for 20 years
LU2022/242	1558A Waimea Highway,	Install a community playground – Gore District
	Mandeville	Council
LU2023/002	108 Frank Street, Gore	Garage within the front yard setback
LU2023/003	12 Pomona Street, Gore	Building coverage breach
NOR2022/1	Pease Street (by MVM)	McNab Street substation - Powerco
SUB2022/183	18-30 McQueen Street	Amend consent condition to provide for
		staging and amend lot layout
SUB2022/232	360 Waimumu Road	Nine lot rural lifestyle subdivision
SUB2022/235	830 Waipahi Highway	Three lot rural subdivision to create two rural
		lifestyle lots
SUB2022/236	259 McKinnon Road	Three lot rural lifestyle subdivision
SUB2022/237	63 Howe Road	Two lot rural subdivision to create one rural
		lifestyle lot

SUB2022/238	59 Morrison Road	Two lot rural subdivision to turn one 4ha lot into two 2ha lots
SUB2022/241	488 Pinnacle Road	Four lot rural subdivision to create three rural lifestyle lots
SUB2023/017	289 Otama Valley Road	Rural boundary adjustment

Other information:

- A total of 100% of resource consents were processed within RMA timeframes.
- On average, for non-notified resource consents, it took 13 working days to process each application.
- All consents were granted non-notified.
- There are currently 32 applications in for processing, 26 of which are on hold pending the deposit to be paid or for further information, written approvals or at applicant's request.